# Corridor 35-43

Windermere Corridor

### Corridor Rationale

The corridor provides connectivity between multiple West-wide energy corridors within northeastern Nevada, including Corridor 17-35 and Corridor 43-44. Input regarding alignment from AWEA, the Idaho Power Company, Maximus USA, the Rocky Mountain Area Transmission Study, and the Western Utility Group during scoping for the WWEC PEIS suggested following this route. There are no planned transmission or pipeline projects within the corridor and no pending or recently authorized ROWs within or intersecting the corridor.

#### **Corridor location:**

Nevada (Elko Co.) BLM: Wells Field Office Regional Review Region(s): Region 3

#### Corridor width, length:

Width 3,500 ft 8.4 miles of designated corridor 15.3 mile-posted route, including gaps

#### Sec 368 energy corridor restrictions: (N)

corridor is multi-modal

### Corridor of concern (N)



Figure 1. Corridor 35-43

#### **Corridor history:**

- Locally designated corridor prior to 2009 (N)
- Existing infrastructure (N)
- Energy potential near the corridor (N)
- Corridor changes since 2009 (N)
  - 2015 NVCA ARMPA for GRSG narrowed ROW corridors within PHMAs and GHMAs to no more than 3,500 ft. In the PEIS, the corridor was designated with a 3,500 ft width, so the ARMPA did not change corridor width.

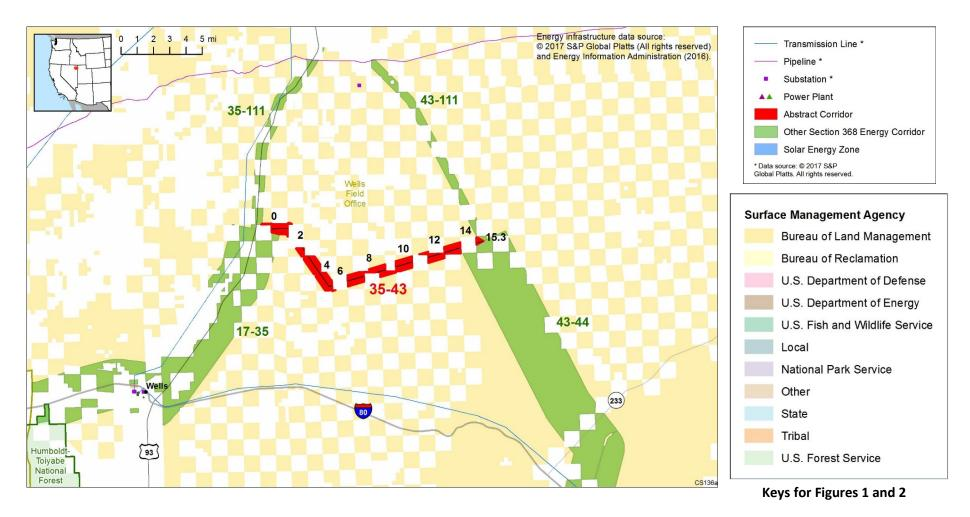


Figure 2. Corridor 35-43 and nearby electric transmission lines and pipelines

# Conflict Map Analysis

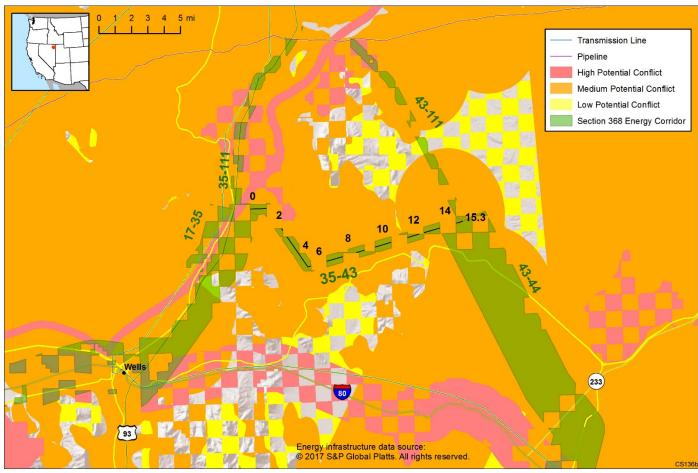


Figure 3. Map of Conflict Areas in Vicinity of Corridor 35-43

Figure 3 reflects a comprehensive resource conflict assessment developed to enable the Agencies and stakeholders to visualize a corridor's proximity to environmentally sensitive areas and to evaluate options for routes with lower potential conflict. The potential conflict assessment (low, medium, high) shown in the figure is based on criteria found on the **WWEC Information Center at** www.corridoreis.anl.gov. To meet the intent of the Energy Policy Act and the Settlement Agreement siting principles, corridors may be located in areas where there is potentially high resource conflict; however, where feasible, opportunity for corridor revisions should be identified in areas with potentially lower conflict.

Visit the 368 Mapper for a full view of the Potential conflict map (https://bogi.evs.anl.gov/section368/portal/)

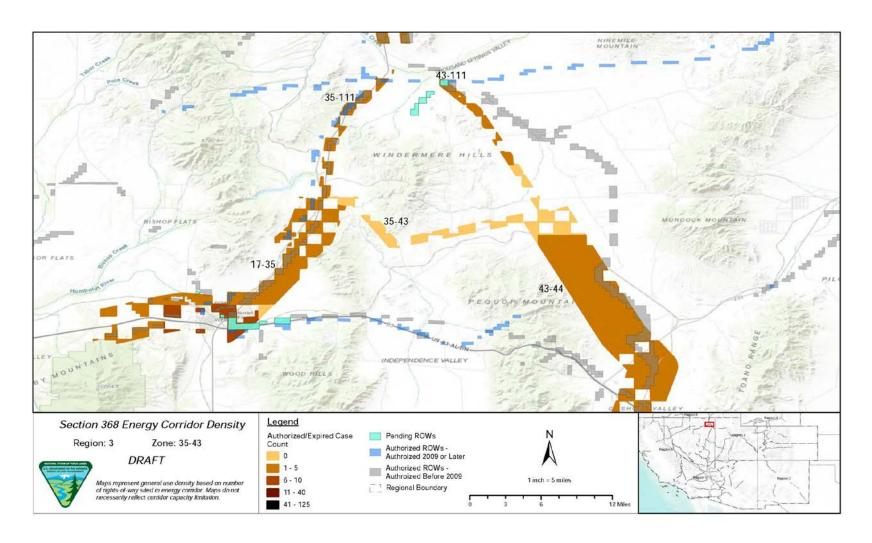


Figure 4. Corridor 35-43, Corridor Density Map

Figure 4 shows the density of energy use to assist in evaluating corridor utility. ROWs granted prior to the corridor designation (2009) are shown in grey; ROWs granted after corridor designation are shown in blue; and pending ROWs under current review for approval are shown in turquoise. Note the ROW density shown for the corridor is only a snapshot that does not fully illustrate remaining corridor capacity. Not all ROWs have GIS data at the time this abstract was developed. BLM and USFS agencies are currently improving their ROW GIS databases and anticipate more complete data in the near future.

## General Stakeholder Feedback on Corridor Utility

Stakeholders questioned the utilization of the corridor and suggested a preferred location might be co-located with the existing 1-80 corridor.

### Corridor Review Table

The table below captures details of the Agencies' review of the energy corridor. Consideration of the general corridor siting principles of the 2012 Settlement Agreement framed each corridor review, to identify potential improvements to maximize corridor utility and minimize impacts on the environment. Initial Agency analysis is provided to facilitate further discussion during stakeholder workshops.

CORRIDOR 35-43 REVIEW TABLE									
ID	Agency	Agency Jurisdiction	County	Primary Issue	Corridor Location (by Milepost [MP])	Source	Agency Review and Analysis <sup>1, 2</sup>		
	ENVIRONMENTAL RESOURCE ISSUES  Specially Designated Areas								
35-43 .001	BLM	Wells FO	Elko, NV	California NHT	MP 0	GIS Analysis: NHT intersects corridor.	There is an opportunity for the Agencies to consider adding an IOP for NSTs and NHTs to ensure appropriate consideration occurs with proposed development within the energy corridor. (2)		
35-43 .002	BLM	Wells FO	Elko, NV	Four Trails Feasibility Study	MP 0	GIS Analysis: study trail intersects corridor.			
Ecology									
35-43 .003	BLM	Wells FO	Elko, NV	GRSG (BLM and USFS sensitive species) NVCA GRSG PHMA NVCA GRSG GHMA	MP 0 to MP 4 and MP 12 to MP 15 MP 4 to MP 12	RFI: delete/replace the corridor-there is 100% overlap with GRSG PACs.  GIS Analysis: GRSG PHMAs intersect corridor.  GIS Analysis: GRSG GHMA intersects corridor.	There is a potential opportunity to shift the entire corridor approximately 7 mi south to align with the existing road and or existing 138-kV transmission line. This shift would still provide east/west energy connectivity while further reducing potential impacts on GRSG PHMA. (2)		
						Comment on abstract: apply a 4-mi buffer around corridor. This corridor contains 45,523 acres of priority GRSG habitat and 52,694 acres of general GRSG habitat. These categories of habitat are essential for the GRSG life cycle.			

CORRIDOR 35-43 REVIEW TABLE								
ID	Agency	Agency Jurisdiction	County	Primary Issue	Corridor Location (by Milepost [MP])	Source	Agency Review and Analysis <sup>1, 2</sup>	
						Comment on abstract: Delete/replace the corridor: 100% overlap with GRSG PACs. Corridor intersects with GRSG PHMAs and PACs.		
35-43 .004	BLM	Wells FO	Elko, NV	GRSG leks	MP 1	Comment on abstract: 2 active leks, and 2 unknown status leks.	There is a potential opportunity to shift the entire corridor approximately 7 mi south to align with the existing road	
					MP 15	1 GRSG lek with a currently unknown activity status.	and or existing 138-kV transmission line. This shift would still provide east/west energy connectivity while	
						These sites are crucial for breeding season. Unknown status means that more information or data needs to be collected at this time, but this is likely to be a significant area for breeding.	further reducing potential impacts to GRSG leks. (2)	
35-43 .005				Special status species	Not specified.	Comment on abstract: Additional species not identified in the corridor abstract may be present: Clover Valley Speckled Dace, Independence Valley Speckled Dace, Lahontan Cutthroat Trout, and Whitebark Pine.  Conduct further analysis to determine the presence of abovementioned species.	This corridor location within the current range where these species may occur is not easily resolved or avoided by corridor-level planning because alternate routes would still require siting through the current range of these species. Further analysis to determine the presence of these species occurring within the area will be considered outside of corridor-level planning. (3)	
35-43 .006	BLM	Wells FO	Elko, NV	Pronghorn Antelope	MP 6	Comment on abstract: these areas have been identified as crucial winter habitat for Pronghorn Antelope and should be avoided if at all possible.	Ungulate winter habitat is an important consideration but further analysis of this species is not a consideration for corridor-level planning. (3)	
Visual R	Visual Resources							
35-43 .007	BLM	Wells FO	Elko, NV	VRM Class II	MP 3	GIS Analysis: VRM Class II area and corridor intersect.	There is an opportunity for the Agencies to consider adding an IOP related to Visual Resources to ensure	

CORRIDOR 35-43 REVIEW TABLE							
ID	Agency	Agency Jurisdiction	County	Primary Issue	Corridor Location (by Milepost [MP])	Source	Agency Review and Analysis <sup>1, 2</sup>
							appropriate consideration occurs with proposed development within the energy corridor. (2)
35-43	BLM	Wells FO	Elko, NV	VRM Class IV	MP 0 to MP 1, MP 2 to	GIS Analysis: VRM Class IV areas	The existing corridor location best
.008					MP 15	and corridor intersect.	meets the siting principles. (1)
Land Use Concerns							
Military and Civilian Aviation							
35-43	BLM	Wells FO	Elko, NV	Utah Test and	Entire corridor	Comment on corridor: corridor	The concern related to MTRs is noted
.009				Training Range		is adjacent to the Utah Test and	and the adherence to existing IOP
						Training Range Operations. All	regarding coordination with DoD would
						Restricted Airspace needs to be	be required to ensure this potential
						avoided due to hazardous	conflict is considered at the
						operations and access to any	appropriate time. In addition, there is
						sites. Height should be no	an opportunity to consider a revision to
						higher than existing structures if	the existing IOP to include height
						outside the Restricted Airspace.	restrictions for corridors in the vicinity
							of DoD training routes. (2)

<sup>&</sup>lt;sup>1</sup> Projects proposed in the corridor would be reviewed during their ROW application review process and would adhere to Federal laws, regulations, and policy.

## Abstract Acronyms and Abbreviations

ARMPA = Approved Resource Management Plan Amendment; AWEA: American Wind Energy Association; BLM = Bureau of Land Management; ESA = Endangered Species Act; FO = Field Office; GHMA = General Habitat Management Area; GIS = geographic information system; GRSG = Greater Sage-grouse; IOP = interagency operating procedure; MP = milepost; NHT = National Historic Trail; NST = National Scenic Trail; NVCA = Nevada and Northeastern California; PAC = Priority Area for Conservation; PHMA = Priority Habitat Management Area; PEIS = Programmatic Environmental Impact Statement; RFI = request for information; ROW = right-of-way; USFS = U.S. Forest Service; USFWS = U.S. Fish and Wildlife Service; VRM = Visual Resource Management; WWEC = West-wide Energy Corridor.

<sup>&</sup>lt;sup>2</sup> (1) = confirm existing corridor best meets siting principles; (2) = identify opportunities to improve corridor placement or IOPs; (3) = acknowledge concern not easily resolved or avoided by corridor-level planning.