Corridor EIS Archives EM009

From: Kotek, Thomas J.

Sent: Tuesday, July 11, 2006 4:54 PM

To: Corridor EIS Archives

Subject: FW: Preliminary Draft Corridor Map Question about Web Commenting

Importance: High

From: Michael Burke [mailto:Michael_Burke@transcanada.com]

Sent: Wednesday, July 05, 2006 3:13 PM

To: corridoreiswebmaster

Subject: Preliminary Draft Corridor Map Question about Web Commenting

Importance: High

I would like to submit ESRI ArcMap (version 9.1) files and pdf files with proposed corridor information. I note that file types are limited in the e-mail standard comment form. What is the best way to get this information to your office for consideration in the PEIS process? Thanks in advance for your help.

Michael B. Burke Project Development Manager TransCanada's GTN & NBP Systems 1400 SW Fifth Ave., Suite 900 Portland, OR 97201 (503) 833-4509 (503) 816-2780 cell (503) 833-4954 fax michael_burke@transcanada.com

This electronic message and any attached documents are intended only for the named addressee(s). This communication from TransCanada may contain information that is privileged, confidential or otherwise protected from disclosure and it must not be disclosed, copied, forwarded or distributed without authorization. If you have received this message in error, please notify the sender immediately and delete the original message. Thank you.



July 07, 2006

Robert Sullivan
Energy Corridor PEIS Webmaster
Environmental Science Division
Argonne National Laboratory
9700 South Cass Avenue
EVS/900
Argonne, IL 60439
(630) 252-6182

Subject: West-wide Energy Corridor Programmatic Environmental Impact Statement

On November 2, 2005, TransCanada's Gas Transmission Northwest (GTN) and North Baja Pipeline (NBP) submitted comments regarding the West-wide Energy Corridor Programmatic Environmental Impact Statement (PEIS). Recently, maps have been made available that show potential corridors on Federal lands. We would like to provide updated information regarding the maps which reflects new corridor routing information that TransCanada has developed for three natural gas pipeline projects that we are considering in Oregon, Arizona, and California.

Enclosed is a CD containing files that depict the routes for each of the three projects. These routes show our current plans for these pipeline projects. The Oregon project is shown in the current maps. However, recently changes have been made to the route. The Arizona and California projects, which generally follow existing linear facilities, are not shown in the current maps. We hope that the maps in the PEIS can be modified to reflect the most recent information that we can provide regarding these important project.

Thank you for considering our comments.

Sincerely,
MJB. R.L.

Michael B. Burke

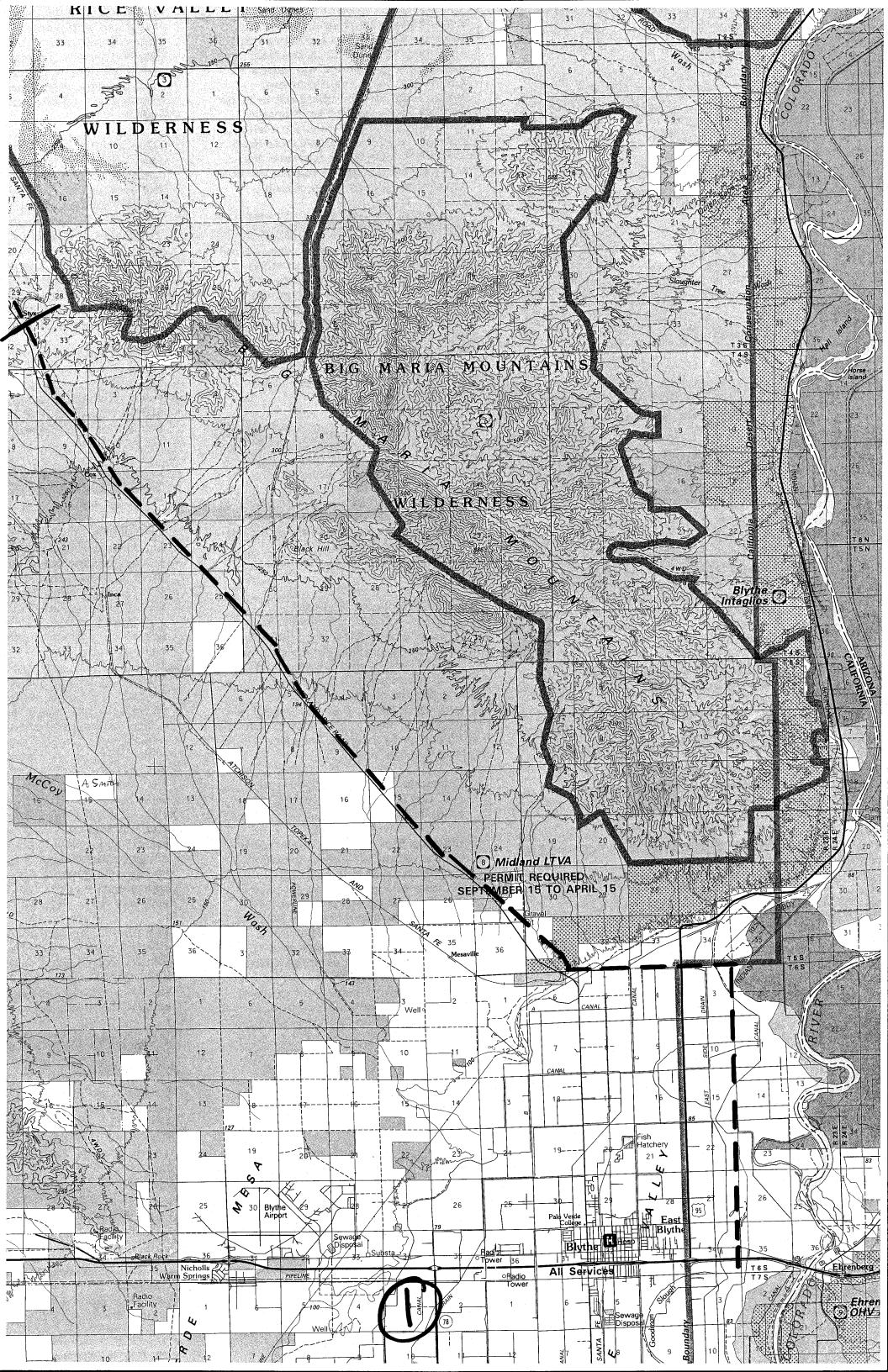
Project Development Manager TransCanada's GTN & NBP Systems 1400 SW Fifth Ave., Suite 900

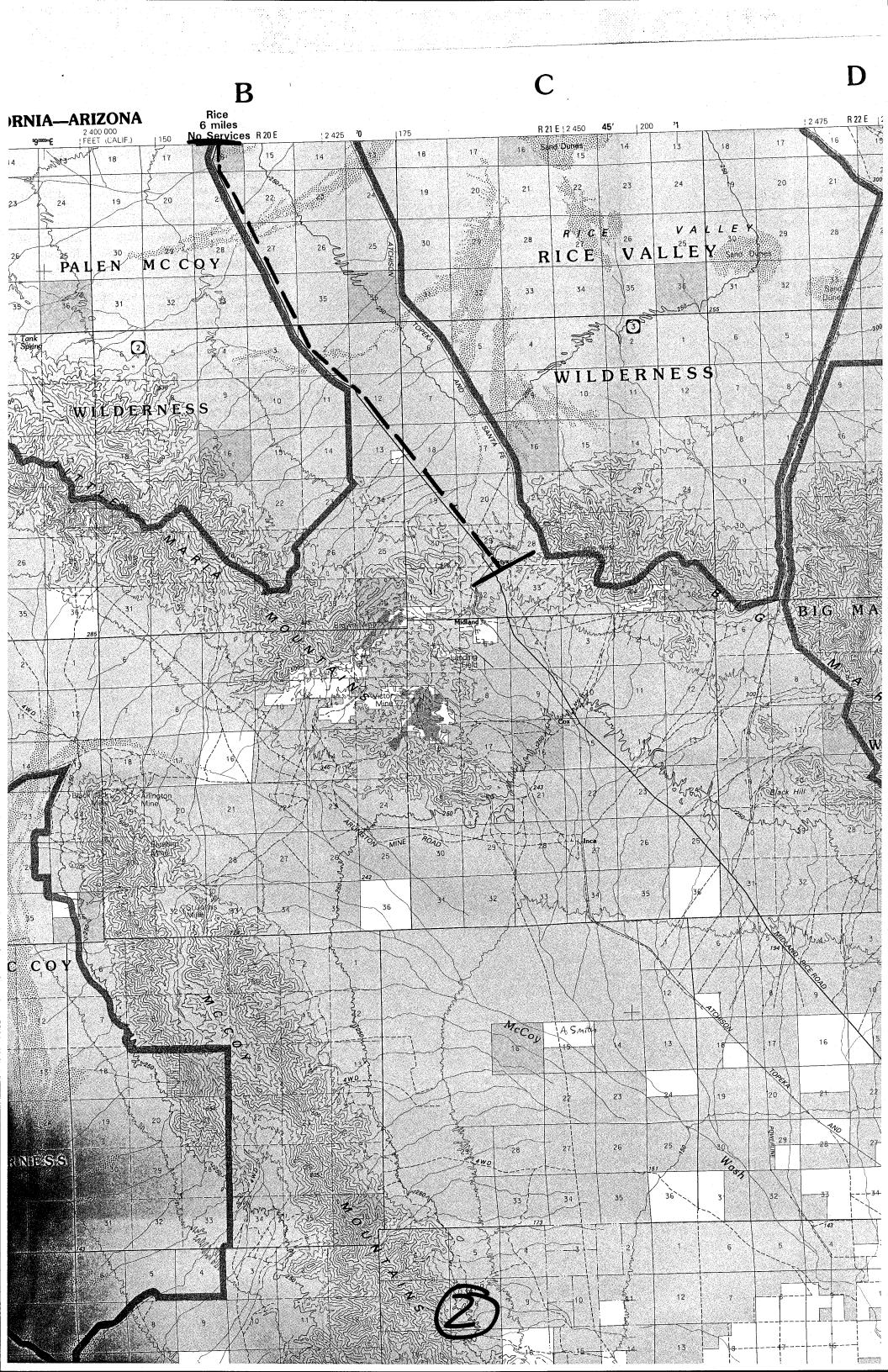
Portland, OR 97201

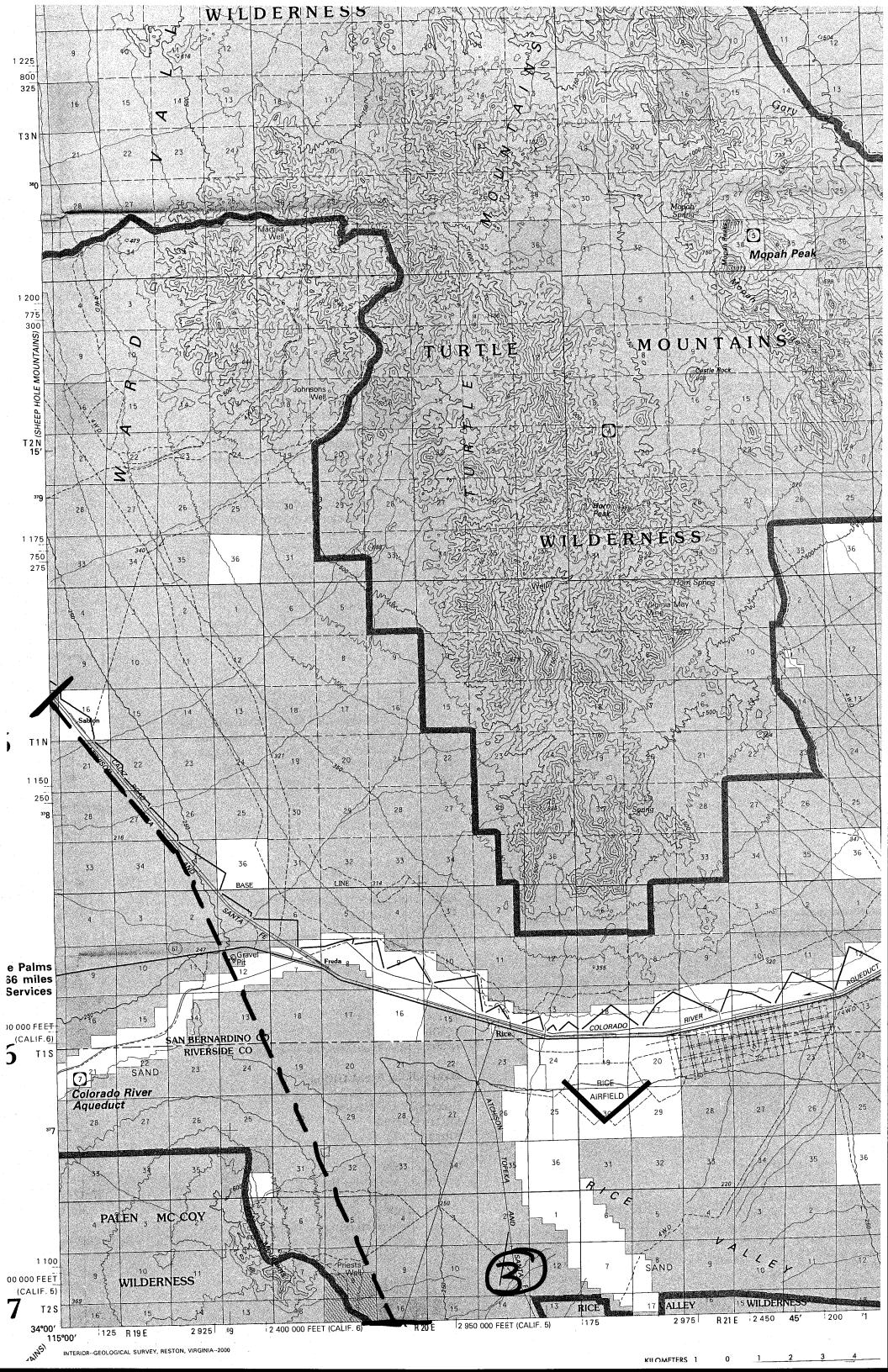
(503) 833-4509

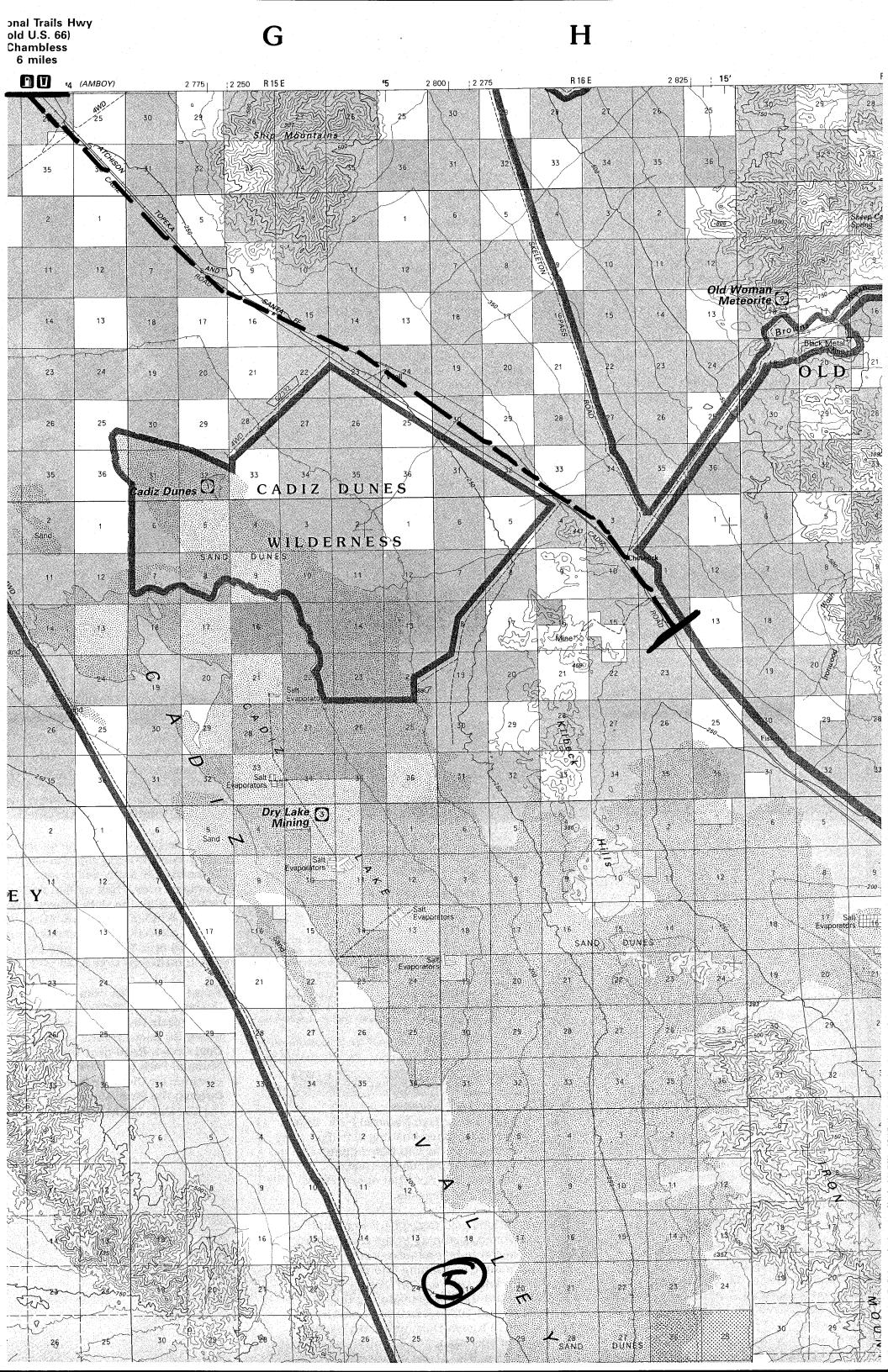
(503) 833-4954 fax

michael burke@transcanada.com

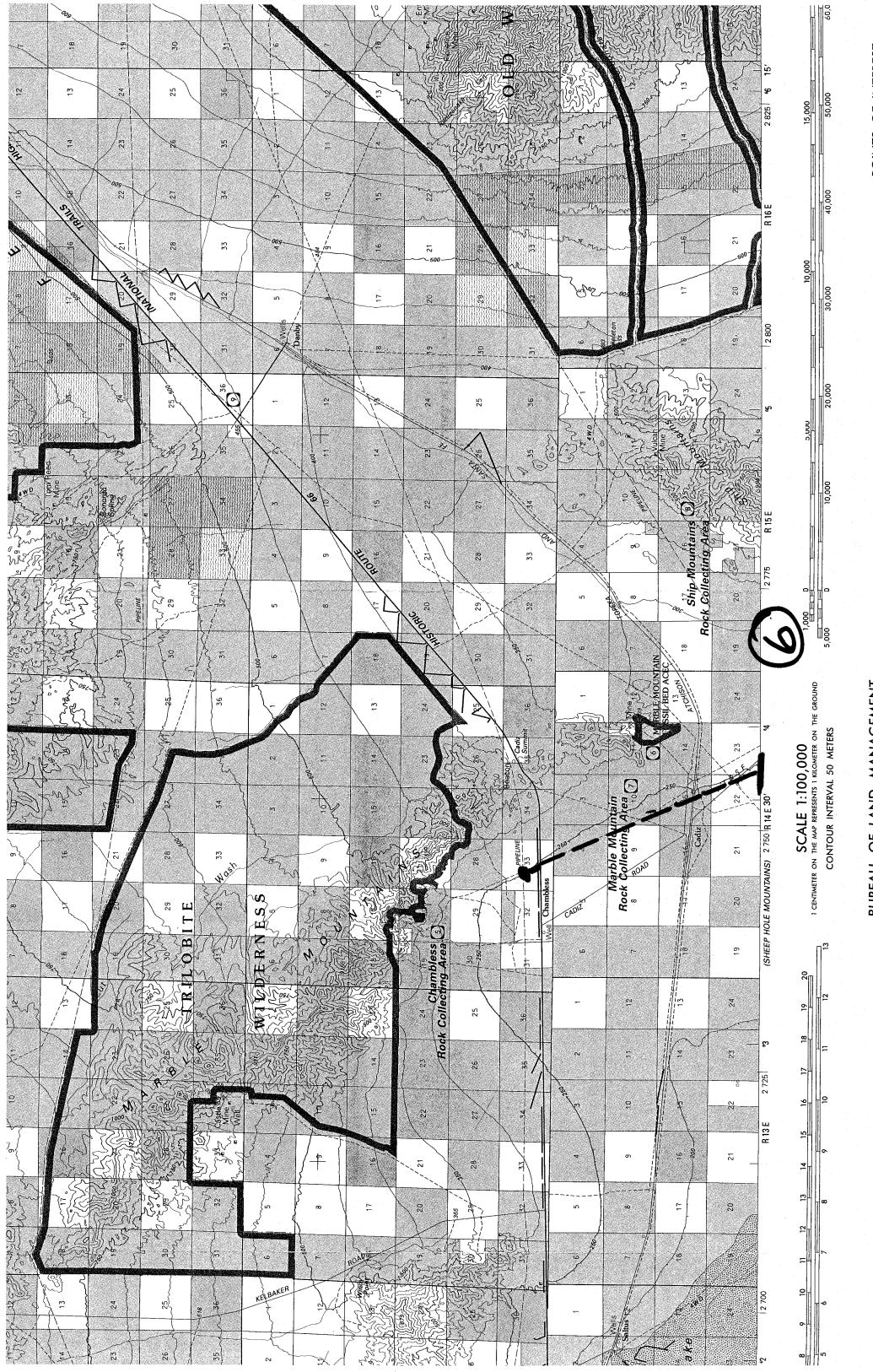








BUREAU OF LAND MANAGEMENT



Oregon Lateral

